CENG 491 COMPUTER ENGINEERING DESIGN



RAILWAY INFORMATION SYSTEM BUGBUSTERS

Outline

- Team Members
- Problems
- Motivation
- Project Definition
- Design & Implementation
- Work Done
- Future Work
- Questions



Halim Çağrı ATEŞ (livefrom Paris) Caner ÇAKMAK

LC

46

0131

SIL

VIATIONAL

Ozge PR



-



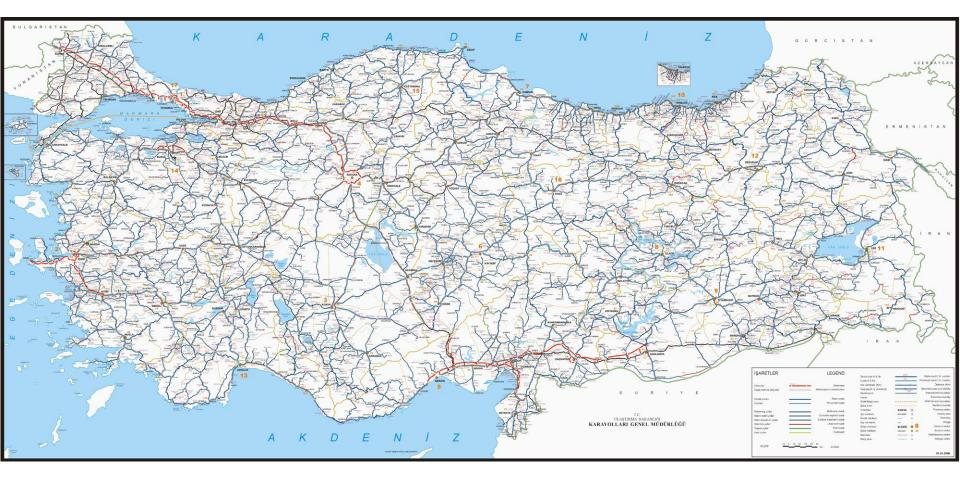
Problems

- Machinists have to check speed limit from Livre
- Current system is very complicated and dirty
- Inefficient use of GPS devices
- Lack of systems used in abroad

Motivation

- To attract public interest on railways
 - Public transportation means:
 - Less traffic jam
 - Less traffic accidents
 - Less pollution
- Why railways?

Turkish Highways Map



Turkish Railways Map



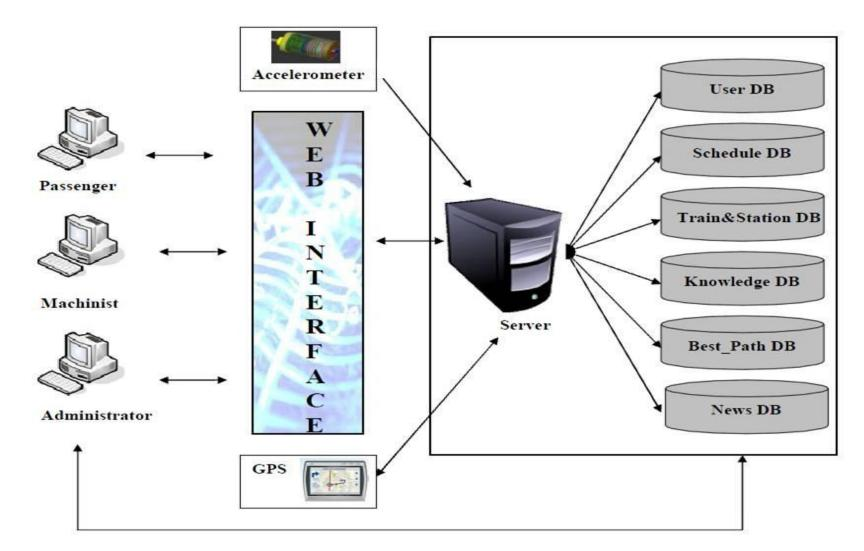
Project Definition

- RIS is a project to enhance the service quality for:
 - Machinists
 - Administrators
 - Passengers

Project Definition

- Goals:
 - Efficient use of GPS devices
 - Design a machinist panel
 - Implement a best path search

Design & Implementation



Design & Implementation

- Softwares & Technologies
 - AutoCAD® Map 3D
 - AutoCAD MapGuide® Viewer
 - Apache Server / Apache Tomcat
 - Eclipse
 - MySQL
 - HTML, CSS, PHP
 - Java
 - JavaGPS simulator
 - JTrac

Design & Implementation

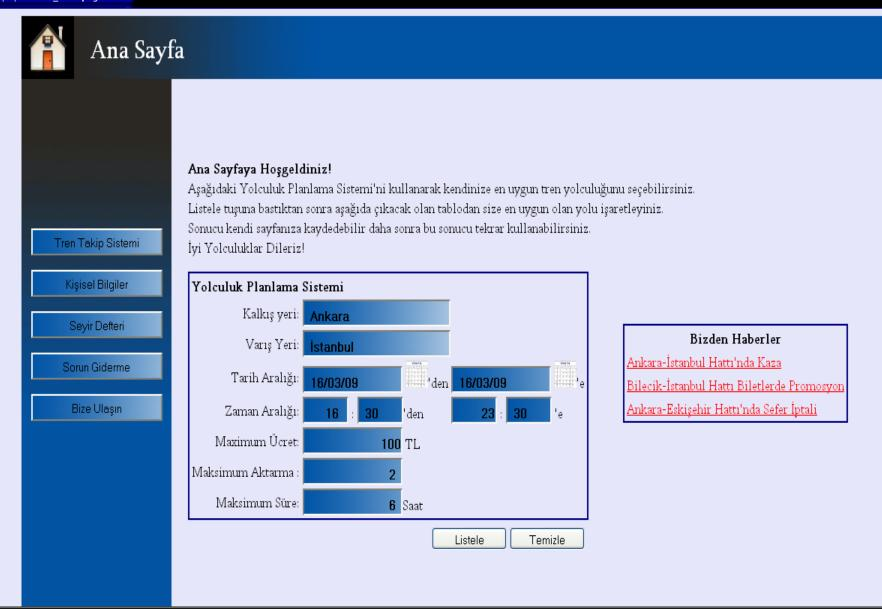
• User Interfaces

Bitti

🛃 Başlat

C

🕙 Mozilla Firefox



🎱 Mozilla Firefox

Bitti

🛃 Başlat

6

ど Mozilla Firefox



Do<u>s</u>ya Dü<u>z</u>en Görünü<u>m G</u>eçmiş Y<u>e</u>r İmleri Araçlar <u>Y</u>ardım

📄 file:///C:/Docu...s_homepage.htm

le en la le esta parte de la inte
Sorun Giderme
Bize Ulaşın



Seçenek	Tarih	Tren No	Kalkış Yeri	Kalkış Saati	Varış Yeri	Varış Saati	Yolculuk Süresi	Ūcret	Aktarma
	16.03.09	TR001	Ankara	17:40	Eskişehir	18:40	01.00	10 TL	
1	16.03.09	TR002	Eskişehir	18:50	Bilecik	21:00	02.10	12 TL	2
	16.03.09	TR003	Bilecik	21.10	İstanbul	22.10	01.00	10 TL	
🗖 Toplam:	16.03.09		Ankara	17.40	İstanbul	22.10	04.30	42 TL	2
2	16.03.09	TR004	Ankara	17.30	İstanbul	21.30	04.00	72 TL	0
🗹 Toplam	16.03.09	TR004	Ankara	17.30	İstanbul	21.30	04.00	72 TL	0
	16.03.09	TR005	Ankara	18.30	Bilecik	21.30	03.00	27 TL	
3	16.03.09	TR006	Bilecik	21.50	İstanbul	23.40	01.50	20 TL	
🗹 Toplam	16.03.09		Ankara	18.30	İstanbul	23.40	05.10	47 TL	1

Kaydet Sil

📑 file:///C:/Docu...us/machome.htm



- 7 🛛

Bitti

🛃 Başlat

📑 file:///C:/Docu...nBugBus/KDB.htm



_ 7 🛛

Dosya Düzen Görünüm Geçmiş Yer İmleri Araçlar Yardım

📄 file:///C:/Docum...nistmonitor.htm

Tren Takip Sistemi



Seçilen Trenin Bilgileri							
Seçtiğiniz Hat:	Ankara - İstanbul Hattı	<					
Seçtiğiniz Tren:	Anadolu Ekspresi	*					
Çıkış Yeri:	Ankara	*					
Çıkış Saati:	12.00.00	*					
Konum:	Fenerbahçe-Söğütlüçeşme 870.metre						
Hız:	100 km/sn						
Sonraki Durak:	Sõğūtlüçeşme						
3eklenen Varış Saati	17.55.00						
Son Durak:	Haydarpaşa						
eklenen Varış Saati:	18.10.00						

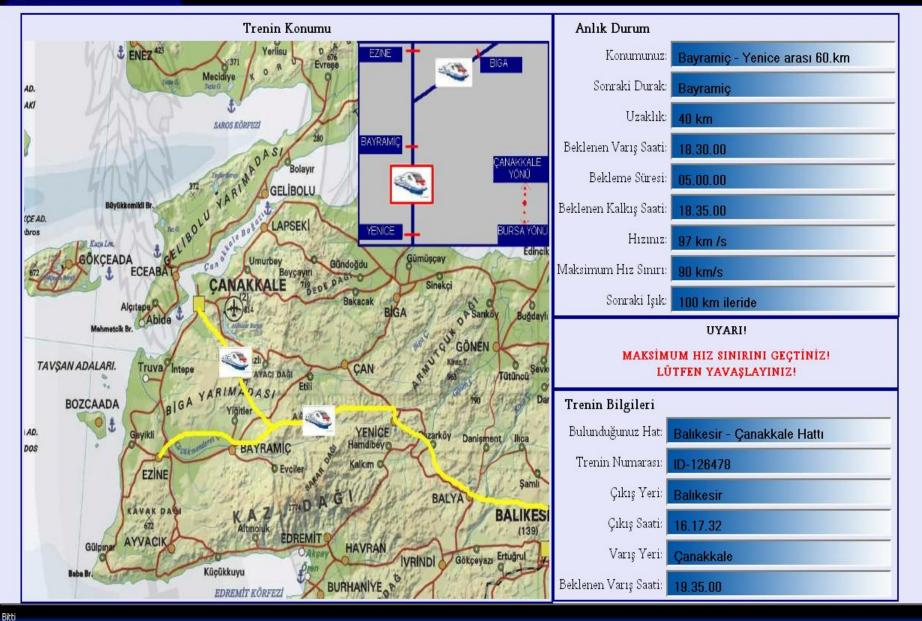
😢 🛦 👬 🛄 🕬 🕵 🖉 🖓 🎒 13:49

🕙 Mozilla Firefox

Do<u>s</u>ya Dü<u>z</u>en Görünü<u>m G</u>eçmiş Y<u>e</u>rİmleri Araçlar <u>Y</u>ardım

FX

File:///C:/Docum...nistmonitor.htm



📝 C:\Documents and Se...

Work Done

- We have:
 - Interviewed with machinists
 - Visited TCDD Control Center
 - Designed user interfaces
 - Started to construct railway network
 - Implemented databases

Future Work

- GPS simulation will be integrated
- Accelerometer connection will be established
- Best path algorithm will be implemented
- Railway network will be completed
- Knowledge Database will be constructed

References

- AutoDesk Foudation. (2001). Autodesk home. Retrieved from http://usa.autodesk.com/
- Apache Tomcat, . (2000). Apache tomcat Welcome. Retrieved from http://tomcat.apache.org/
- JTrac. (2008). Jtrac features. Retrieved from http://www.jtrac.info/doc/html/features.html/lssue_tracking_system
- The PHPGroup (2001, dec 11). Php hypertext preprocessor. Retrieved from <u>http://php.net/index.php</u>
- MYSQL Group, . (1999, Jan 27). Mysql open source database. Retrieved from http://www.mysql.com//jsp/
- Apache Software Foundation, . (2009). Welcome to apache foundation. Retrieved from http://www.apache.org/
- Ulrich Walther (2002), JavaGPS. Retrieved from http://javagps.sourceforge.net/

Questions

